

USING LOS ALAMOS COUNTY OPEN SPACE

The Los Alamos County Trail Network is open to non-motorized use only.

Resource Protection: All cultural resources such as Ancestral Pueblo room blocks, pot sherds, petroglyphs, and historical artifacts are protected by Federal and State law. Let all cultural resources lie undisturbed.

Share the Trail: These are multi-use trails for pedestrians, equestrians, and bicyclists. Bicyclists should yield to all other users.

Dogs in Los Alamos County Open Space: All dogs must be on a leash when within 100 yards of a trailhead. Dogs must be under voice and sight control at all times.

Safety: When exploring trails, always carry water, sunscreen, a hat, extra clothing, a flashlight, and a navigational aid.

The foothills, canyons, and mesas in and around Los Alamos are linked by a 58-mile network of trails. Hikers, runners, horseback riders, mountain bikers, and other trail users delight in the variety of trails from which to choose. The trails offer a quick escape from the hectic pace in the town; a route by which to commute to work; an easy stroll or a physical challenge; and a chance to observe wildlife or to soak in impressive views. The County Trail Network links with over 100 miles of trails on the surrounding Santa Fe National Forest and the adjacent Valles Caldera National Preserve. Trailhead guides are available at major trailheads, at the Los Alamos County Customer Care Center in the Municipal Building, at the Los Alamos Chamber of Commerce, and online at the web address below.



For more infomation on Los Alamos County Open Space and Trails, visit www.losalamosnm.us/parks

Download maps and trail descriptions to your mobile device at www.everytrail.com




U

ÖM

Ö

EAST PARK TRAILHEAD





Pueblo Canyon Rim Trail

East Park offers access to both of the major paved pathways in Los Alamos. The Los Alamos Mesa Trail parallels the south rim of Pueblo Canyon for about a half mile for an easy trip, and connects at its east end with the dirt Pueblo Canyon Rim Trail. Across East Road lies the Canyon RIm Trail, which heads east for 1.5 miles along DP and Los Alamos canyons. The Canyon Rim Loop uses both trails for a 4-mile trip with ever-changing views along the entire way. The trailhead also provides access to Graduation Canyon and trails that drop into Pueblo Canyon, such as the Zipline and Camp Hamilton trails.

Finding the Trailhead: From 15th Street and Central Avenue in downtown Los Alamos, head south on 15th. Turn left at the traffic signal at Trinity Drive. Travel east on Trinity past the shopping plazas and continue straight when Trinity merges into East Road. About 0.4 mile from 15th Street, turn left into the East Park parking area. The trailhead on the east side of the lot near the shade structure. There is parking for about 30 vehicles.



GRADUATION POINT

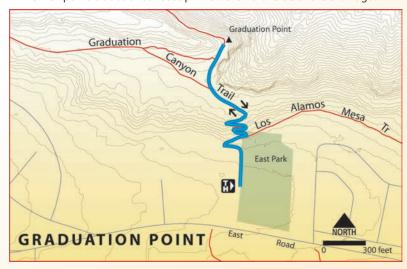


Length: 0.4 miles out and back Fitness Level: easy but rocky in spots Features: views Trail surface: asphalt, packed dirt

Elevation Gain: 150 feet

The Los Alamos Ranch School held its first graduation ceremonies on the rim of Pueblo Canyon at end of what is known as Graduation Canyon. The view from the point is excellent and this short trip is not to be missed.

From the trailhead, walk down the paved path parallel to the fence at the park. Swing around a broad turn and head east along the paved Los Alamos Mesa Trail. In a 100 feet, turn sharply left onto the Graduation Canyon Trail. The trail descends rock stairs, and two switchbacks before reaching a level bench. Cross the drainage bottom and pick up one of the trails to the right. The viewpoint is about 200 feet uphill on the north side of the drainage.



PUEBLO CANYON OVERLOOK



Length: 1.8 miles out and back Fitness Level: easy

Features: views

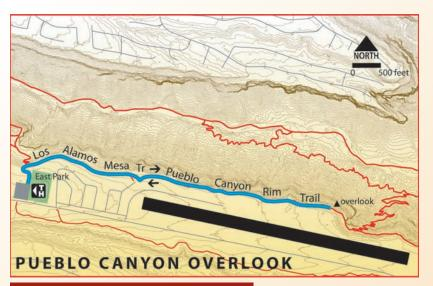
Trail surface: asphalt, packed dirt

Mountain Bike Skill Level: moderate

Elevation Gain: 100 feet

Parts of the Pueblo Canyon Rim Trail are steep and rugged, but the first mile east of East Park is flat and makes for an easy out-and-back trip. The views of Pueblo Canyon from the trail make this a great evening excursion.

From the trailhead, walk down the paved path parallel to the fence at the park. Swing around a broad turn and head east along the paved Los Alamos Mesa Trail. In 0.3 mile, the paved trail bears right. Continue straight on the dirt Pueblo Canyon Rim Trail. Pass behind the buildings at the airport where a signpost will help you relocate the trail. The route now parallels the airport boundary fence. About a mile from the start, the trail abruptly narrows at a steep drop. This spot is perfect to enjoy the view and makes a good turnaround point.



CANYON RIM LOOP



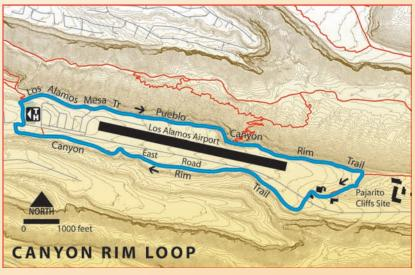
Length: 4 miles roundtrip Fitness Level: moderate Trail surface: asphalt, packed dirt

Elevation Gain: 350 feet Features: views, food

Mountain Bike Skill Level: difficult

This loop connects two paved trail segments with moderately challenging dirt trails to create a nice loop near the downtown area. Businesses along the way can provide refreshment and are often an integral part of the trip. Views of Pueblo or Los Alamos canyon are superb the entire way.

From the trailhead, the paved Los Alamos Mesa Trail skirts the west edge of the park, then passes along the rim of Pueblo Canyon. Near the airport, the path narrows to a dirt track that continues along the north boundary of the airport. About a mile from the start, head down a steep drop on a narrow shelf along the airport fence. The trail drops along the slope, passing the Zipline Trail to the



left. Climb to again travel along the airport fence. At the end of the fence near the Pajarito Cliffs Site, the Pueblo Canyon Rim Trail continues east. A rock cairn marks a connector trail to the south toward the commercial district. The trail crosses behind the Holiday Inn Express, crosses a rock gabion dam, and then swings to the west around the back of the Los Alamos Cooperative Market.

To pick up the Canyon Rim Trail, USE CAUTION and cross State Road 502 to the Canyon Rim Trailhead. The paved Canyon Rim Trail swings to the west and travels along Los Alamos and DP canyons for 1.5 miles. After passing a fire station, the trail heads uphill to East Road. Turn right on the sidewalk and in a few yards there is a safety island in the median so you only have to cross one lane at a time.

HAMILTON/ZIPLINE LOOP



Length: 6.5 miles Fitness Level: difficult

Elevation Gain: 600 feet Features: 360-degree views

Trail surface: asphalt, packed dirt Mountain Bike Skill Level: very challenging

This trip is one of several possible loops in Pueblo Canyon. It offers more than six miles of exploring, but note that the bottom of Pueblo Canyon can be hot in summer.

From the trailhead, head along the paved Los Alamos Mesa Trail. In 0.3 mile, the paved trail bears right. Continue straight on the dirt Pueblo Canyon Rim Trail. Pass behind the buildings at the airport where a signpost will help you relocate the trail. The route now parallels the airport boundary fence. Pass the Zipline Trail (the return leg of this loop) and continue east. Two miles from the start, skirt below the Pajarito Cliffs Site. The loop leaves the mesa top on the Camp Hamilton Trail near the tip of the mesa. Drop on switchbacks to near the canyon bottom where a re-routed trail heads east then north to skirt around conservation areas (do not cross the fences!). In another mile, turn left on the road that serves as the Pueblo Canyon Trail. After the fourth channel crossing, turn left onto the Tent Rocks Trail, then take another left onto the and Zipline Trail. Ascend the south wall of the canyon on more than a dozen switchbacks. Near the mesa top, turn right onto the Pueblo Canyon Rim Trail and take it back to the trailhead.

