

Мар

1

2

3

f 🛃 @CityofAztec

0.8 mi / 1.3 km

1.2 mi / 2.0 km

Elev.

Gain

260

40

220

Trail Name	Difficulty	Route Type	Distance
Fisher Community Trail	Moderate	Out & Back	2.2 mi / 3.6 km

Out & Back

Out & Back

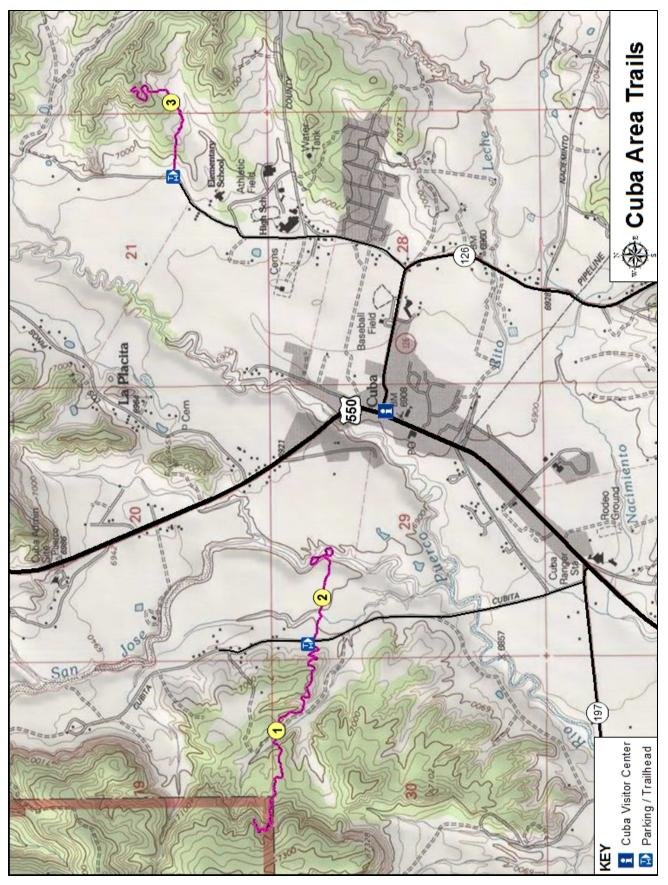
Easy

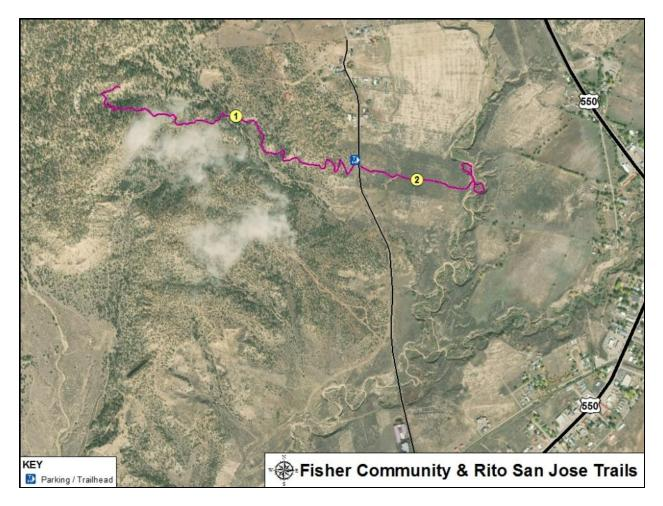
Moderate

Trail Difficulty provided by Alltrails.com

Rito San Jose Trail

School Overlook Trail



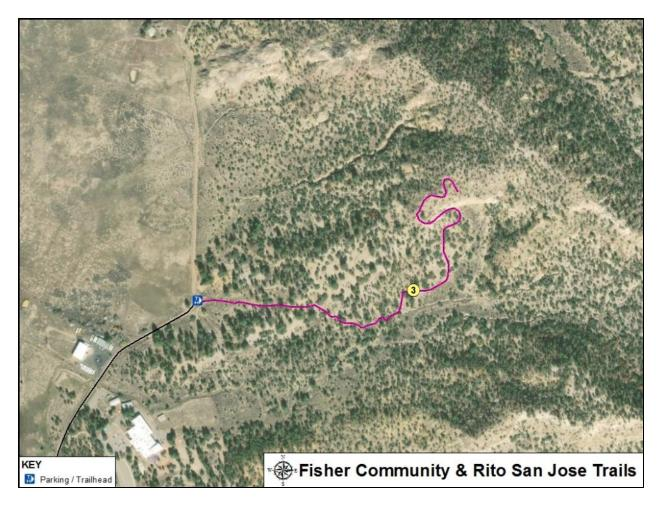


1. Fisher Community

A mild climb up to an overlook to see the surrounding mountains and Cuba valley. Resting points to sit and view the valley.

2. Rito San Jose

An easy short nature hike of less than a mile along San Jose creek.



3. <u>School Overlook</u> A short hike that leads one across some small arroyos and up a sandstone ridge to a high point where there is an overview of Cuba Valley, Nacimiento Mountains, Cuba Mesa and nearby sandstone cliffs.