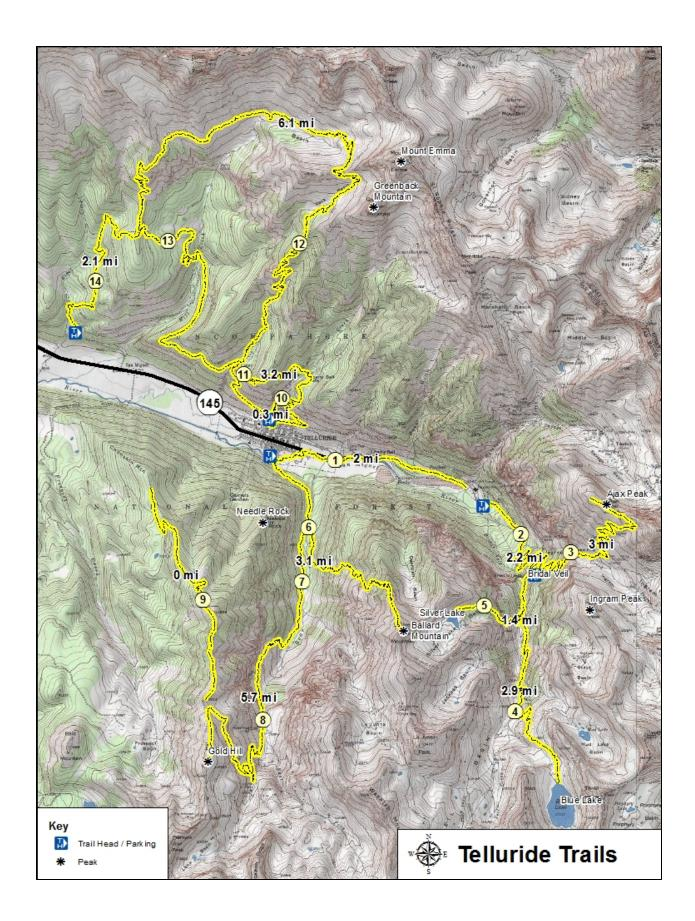


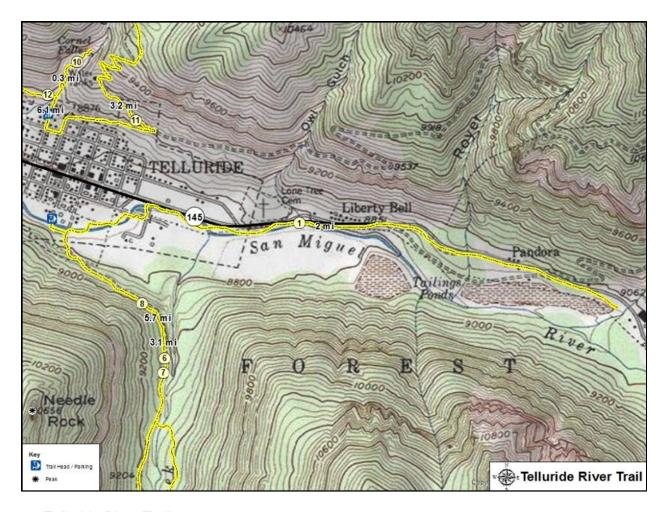


# **Telluride Area Trails**

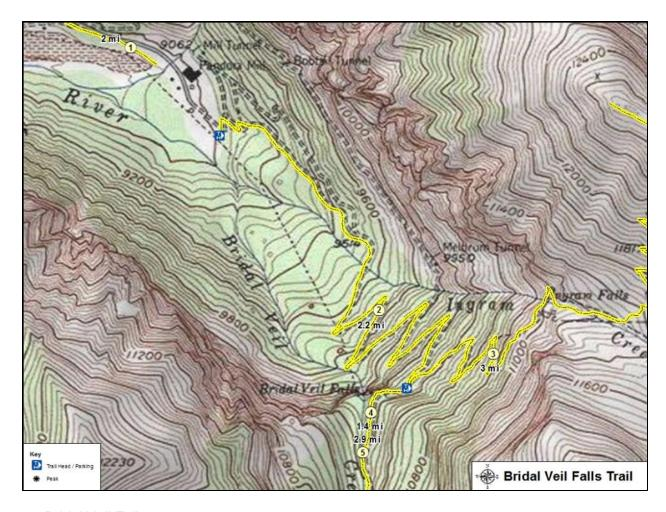
Мар	Trail Name	Difficulty	Route Type	Distance	Elev. Gain
1	Telluride River Trail	Easy	Out & Back	4.0 mi / 6.6 km	240 ft
2	Bridal Veil Falls	Moderate	Out & Back	4.4 mi / 7.0 km	1,360 ft
3	Ajax Peak	Difficult	Out & Back	6.0 mi / 9.6 km	3,800 ft
4	Blue Lake	Moderate	Out & Back	5.8 mi / 9.4 km	1,840 ft
5	Silver Lake	Moderate	Out & Back	2.8 mi / 4.6 km	1,840 ft
6	Ballard Mountain	Difficult	Out & Back	6.2 mi / 10.0 km	3,800 ft
7	Bear Creek	Moderate	Out & Back	4.0 mi / 6.4 km	1,090 ft
8	Gold Hill	Difficult	Out & Back	11.4 mi / 18.2 km	4,130 ft
9	See Forever	Moderate	Out & Back	5.4 mi / 8.6 km	1,700 ft
10	Cornet Falls	Easy	Out & Back	0.6 mi / 1.0 km	300 ft
11	Jud Wiebe Memorial	Moderate	Out & Back	6.4 mi / 10.4 km	1,120 ft
12	Sneffels Highline	Difficult	Out & Back	12.2 mi / 19.8 km	4,350 ft
13	Deep Creek	Difficult	Out & Back	12.2 mi / 19.6 km	3,980 ft
14	Eider Creek	Difficult	Out & Back	4.2 mi / 6.8 km	3,690 ft

Trail Difficulty provided by Alltrails.com



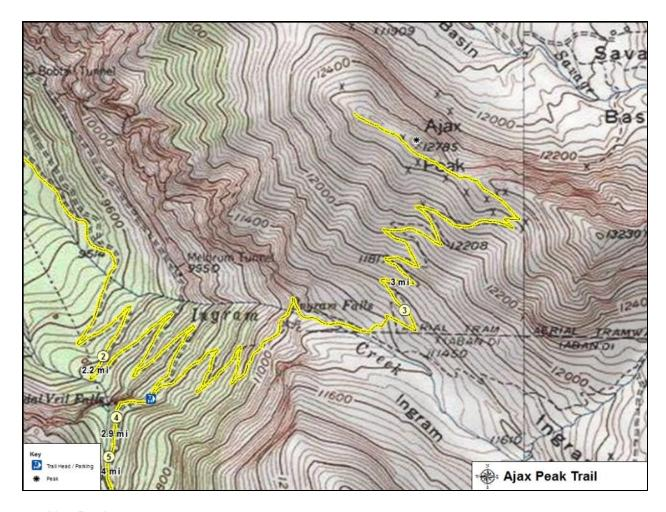


 Telluride River Trail
 Located within the town of Telluride, most of the trail is well established and runs along the
north side of Telluride River.



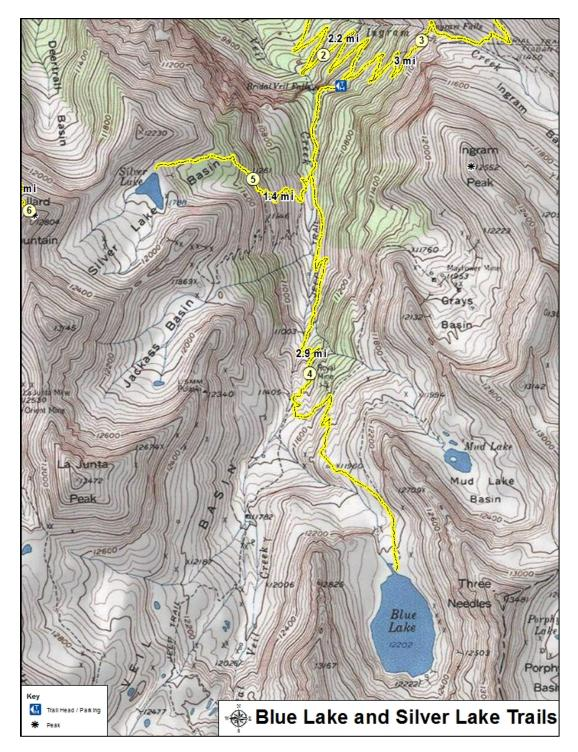
# 2. Bridal Veil Falls

Trail is actually the 4 x 4 road (aka Black Bear Road) up to the power station. Many people drive this route to park above. There is one pull out that allows one to easily access the base of the falls. If walking this road, note that it is heavily trafficked and can be dusty.



# 3. Ajax Peak

One can shorten the distance if one is able to park at the top of Black Bear Road near the power station / Bridal Veil Falls. Otherwise it's a steep incline of switchbacks from the valley floor to the top. Ascending the slope to Ajax Peak is steep with numerous switchbacks. However, the view is breath taking.

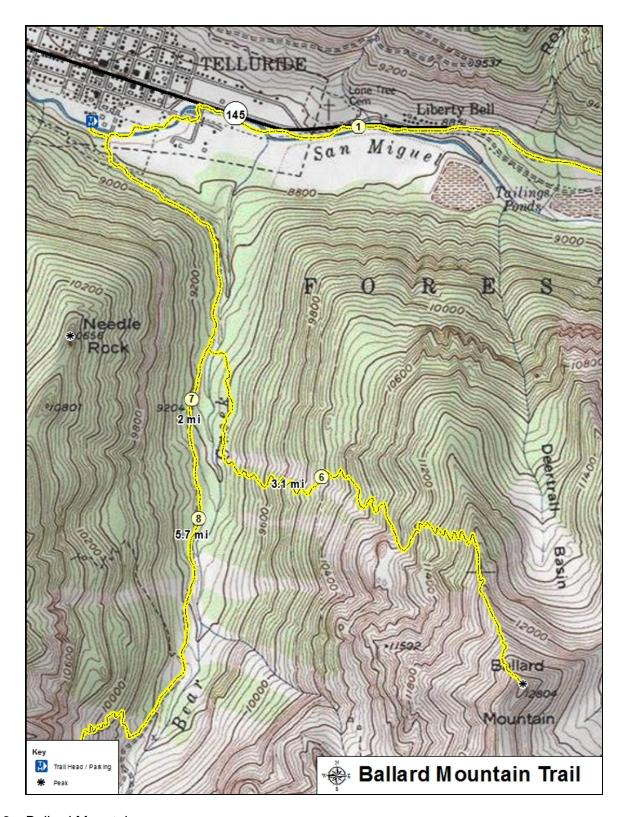


#### 4. Blue Lake

Similar to Ajax Peak, try to reach the power station early and park to avoid Black Bear Road hike. Start of the hike is a steady gradual incline, becoming steep with numerous switchbacks as one approaches Blue Lake.

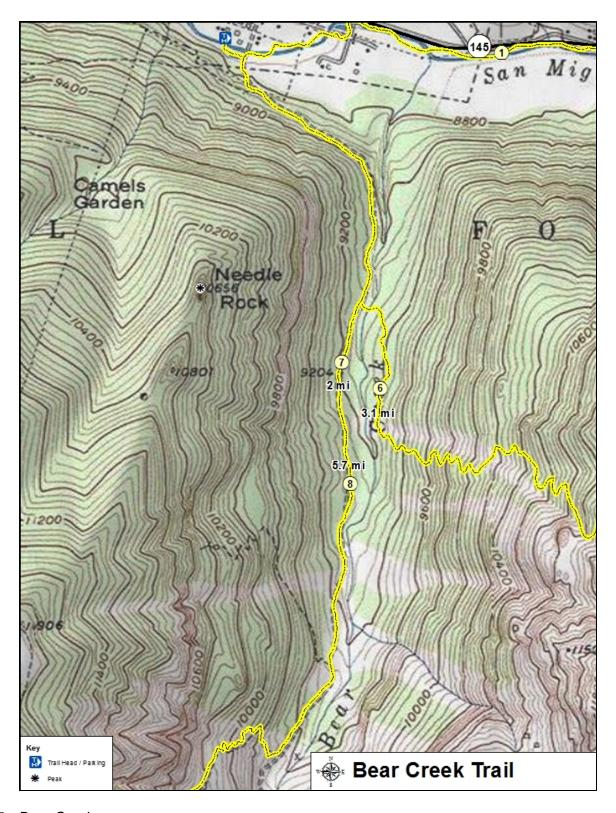
#### 5. Silver Lake

Similar to Ajax Peak, try to reach the power station early and park to avoid Black Bear Road hike. Though a shorter distance than Blue Lake, the hike is more difficult as it is steeper over a shorter distance than the Blue Lake trail. Does require crossing a deep creek.



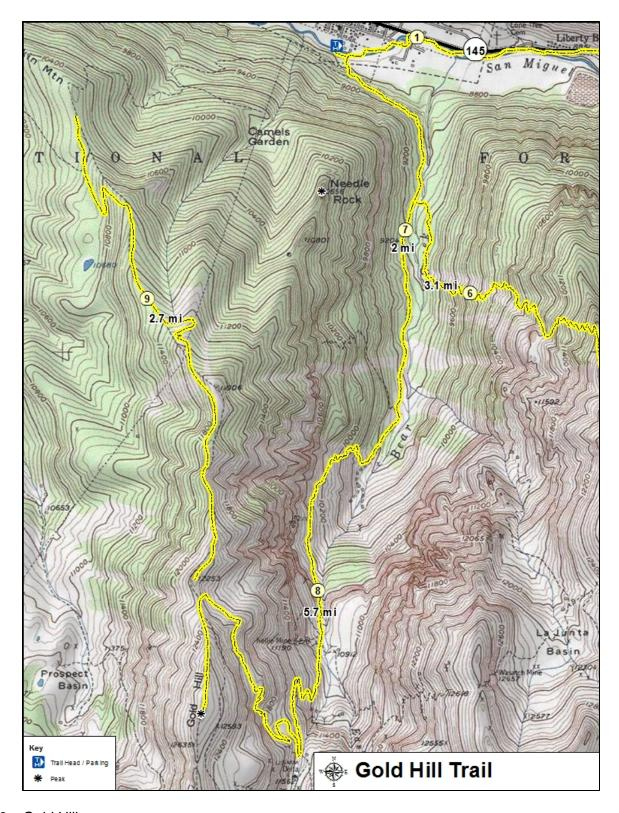
# 6. Ballard Mountain

Trailhead accessible on south side of Telluride, west of the Town Park. Very difficult trail, very steep, and countless switchbacks.



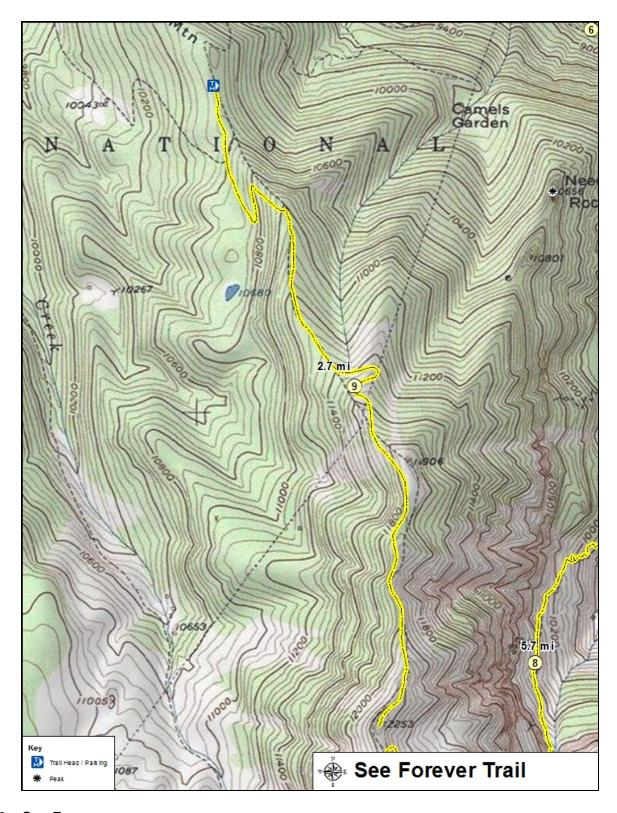
# 7. Bear Creek

Trailhead accessible on south side of Telluride, west of the Town Park. Popular hiking and biking trail. End of the trail provides for a beautiful waterfall. One can take the option and more challenging trail further to Gold Hill.



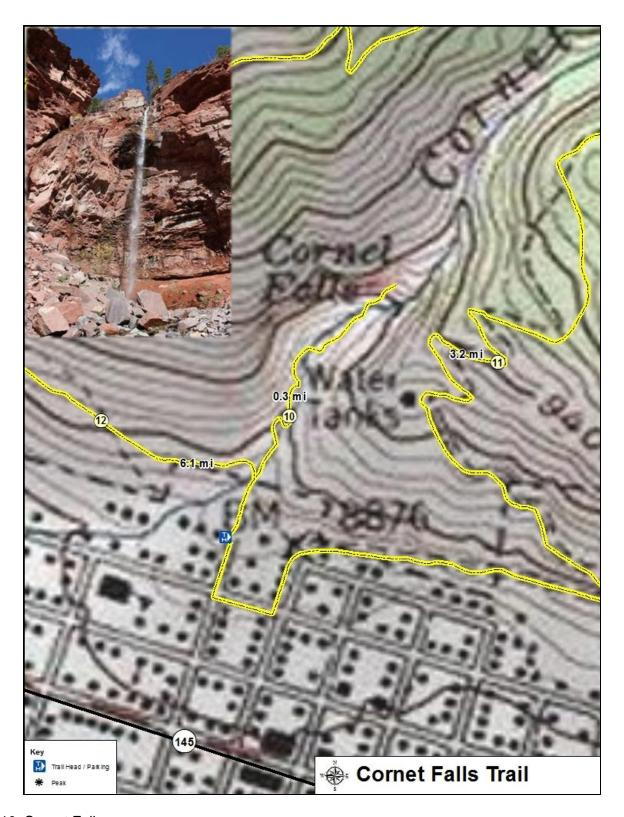
# 8. Gold Hill

This is an extension to the Bear Creek Trail (combined it is a 10.9 mile trek). Last half of the trial is steep with several switchbacks to reach the Gold Hill Peak.



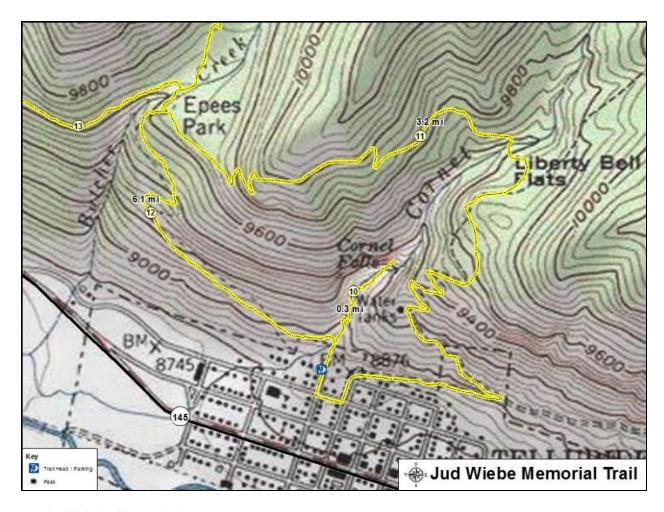
# 9. <u>See Forever</u>

One has to take the Telluride Gondola to San Sophia station to access the trail head. Some inclines involved but best to stay on the service road and avoid the ski paths. Trail ends at the Gold Hill Express Lift.



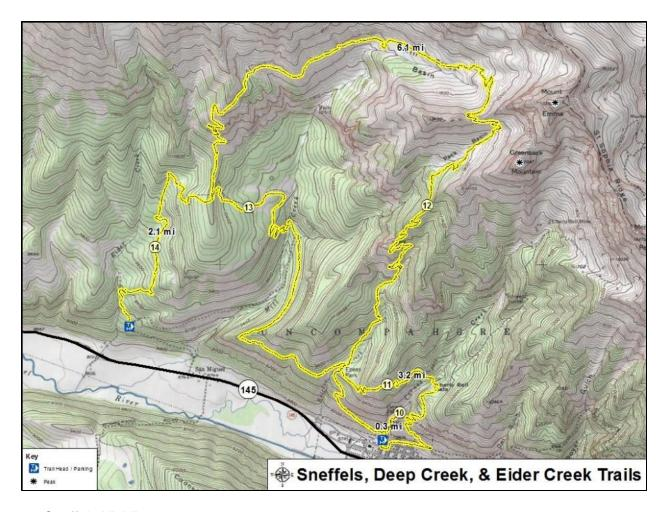
# 10. Cornet Falls

Convenient and relatively easy trail located on the north side of Telluride off of N. Aspen Street. Trail is well defined and ends at Cornet Falls.



# 11. Jud Wiebe Memorial

Trailhead located at the north end of N. Aspen St. Trail forms a loop around Cornet Creek. Recommend going clockwise to better handle the incline at the start of the hike. Nice views of the town and valley through a forest of Aspens.



#### 12. Sneffels Highline

Following parts of the Jud Wiebe Memorial trail, this trail extends further and crosses Deep Creek. Very difficult trail as it covers a vast area.

#### 13. Deep Creek

This trail is an extension of the Jud Wiebe memorial trail. It continues further west and crosses Deep Creek. This trail forms the southern half of Sneffels Highline Trail.

#### 14. Eider Creek

Access to the trail head is off of Mill Creek Road. This trail can be hiked as a simple out & back or part of the Sneffels Highline Trail. Initial start is relatively steep incline up the ridge that follows Eider Creek. The trail ends as it Ts into the Depp Creek Trail.