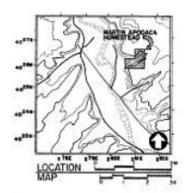
MARTIN APODACA HOMESTEAD EL POLITO EL BUEN PASTOR





THE SAN JUAN BASIN IN NORTHWEST NEW MEXICO HAS A LONG HISTORY OF CULTURAL.

GROUPS OCCUPYING AND THEN ABANDONING AREAS AT BOTH THE REGIONAL AND COMMUNITY LEVEL. DURING THE LATE 19TH AND EARLY 20TH CENTURY A HISPANIC COMMUNITY FLOURISHED.

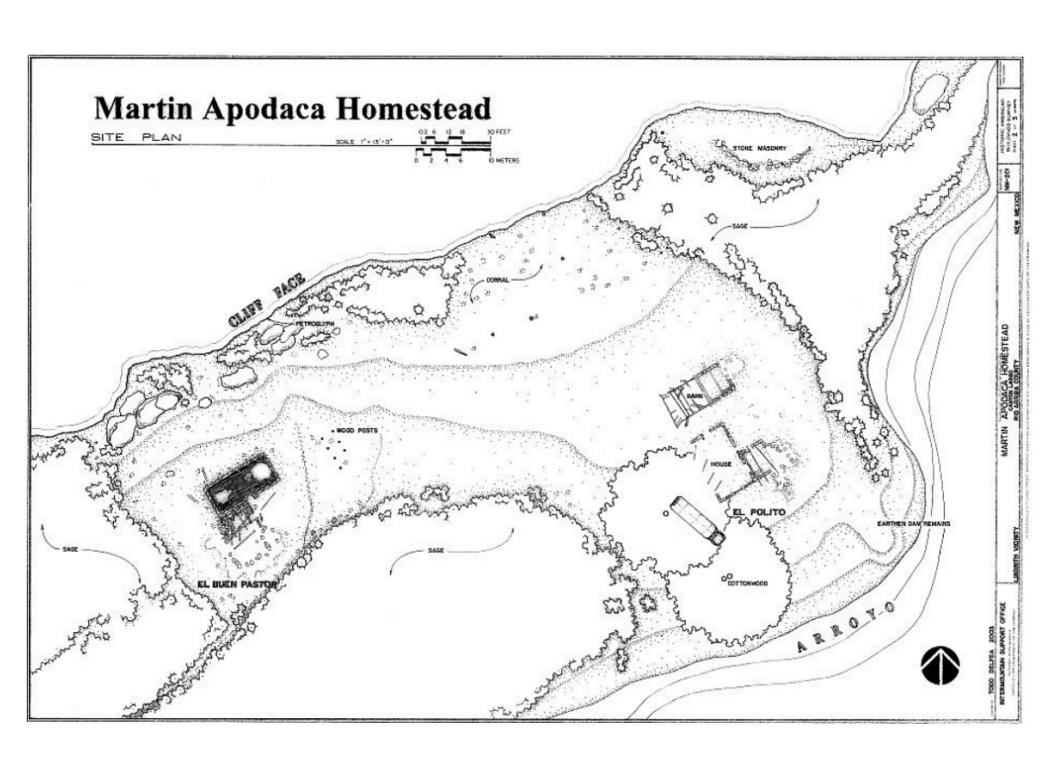
SHORTLY AFTER THE ESTABLISHMENT OF A STAGE LINE TRAVELING THE LENGTH OF CANYON LARGO IN 1865, HOMESTEADERS MOVED INTO THE UPPER PARTS OF THE CANYON, WITH THE EARLIEST HOMESTEADS PATENTED IN 1895. AS MORE HOMESTEADS WERE ESTABLISHED A WIDELY STREAD, BUT ACTIVE COMMUNITY DEVELOPED. HAVING NO CLUSTER OF COMMUNITY STRUCTURES, RATHER THE CHURCH, STORES, POST OFFICE, AND CEMETERY WERE DISPERSED ACROSS THE CANYON. THE COMMUNITY IS STILL REFERRED TO AS HAYNES BY DECENDENTS OF THOSE WHO LIVED THERE.

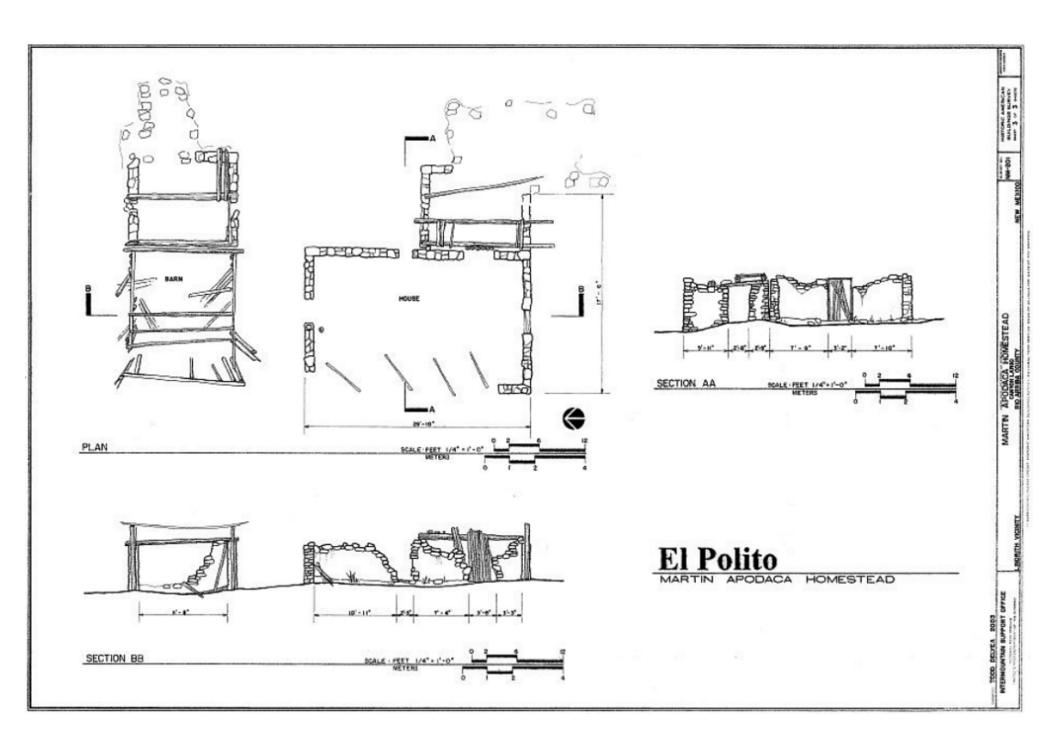
THE MARTIN APODACA HOMESTEAD INCLUDED A HOUSE AND ADJACENT BUILDING, A COMMUNITY CATHOLIC CHURCH NAMED EL BUEN PASTOR ITHE GOOD SHEPHERDI, CORRAL AND LARGE EARTHEN DAMTO HOLD SPRING WATER. TREE-RING DATES FROM WOOD USED IN THE CONSTRUCTION OF THE STRUCTURES INDICATE THAT THE RESIDENCE WAS BUILT IN TWO EPISCOES DATING TO ABOUT BOSAND BIG. SHE. THE CHURCH WAS BUILT ABOUT BIG. THE HOMESTEAD PATENT WAS ISSUED IN 1919.

LATER THE HOMESTEAD BECAME PART OF THE HOMER BARRY RANCH ALONG WITH SEVERAL OF THE OTHER EARLY HOMESTEADS IN LARGO CANYON. MUCH OF THE RANCH WAS LATER SOLD. TO THE NAVAJO TRIBE; AND IN 1991, THE BUREAU OF LAND MANAGEMENT, AS PART OF AN EXCHANGE WITH THE NAVAJO TRIBE, ACQUIRED THE PARCELS CONTAINING THREE OF THE EARLY HOMESTEADS, INCLUDING THE IGOACHE MARTIN APOCACA HOMESTEAD.

THIS PROJECT WAS UNDERTAKEN BY THE HISTORIC AMERICAN BUILDINGS SURVEY (HABS) TEAM OF THE INTERMOUNTAIN SUPPORT OFFICE, NATIONAL PARK SERVICE, UNDER THE DIRECTION OF HISTORICAL ARCHITECT THOMAS G. KECHAN. DOCUMENTATION WAS COMPLETED DURND THE SUMMER OF 2003 BY TODO DELYEA AND VICKY, JACOBSON. ARCHEOLOGICAL CONSULTATION WAS PROVIDED BY BUREAU OF LAND MANAGEMENT ARCHEOLOGIST FEGGY GAUDY, THE BUREAU OF LAND MANAGEMENT PROVIDED FUNDING FOR THIS FROJECT.



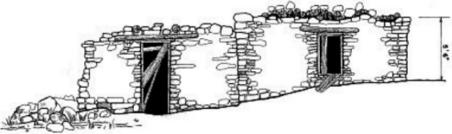




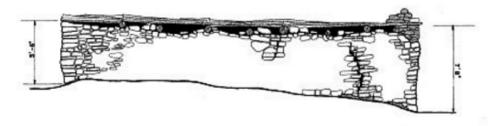




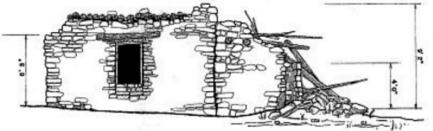




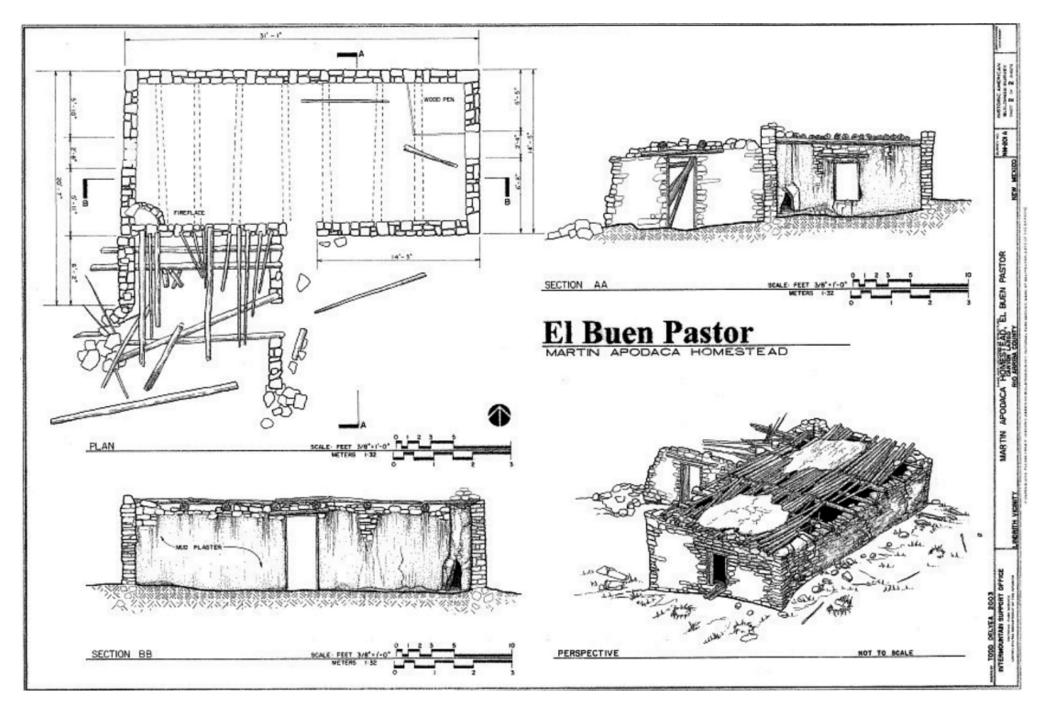












Reference

Historic American Buildings Survey, C. (1933) *Martin Apodaca Homestead, Canyon Largo, Lindrith, Rio Arriba County, NM.* Lindrith New Mexico Rio Arriba County, 1933. Documentation Compiled After. [Drawing] Retrieved from the Library of Congress, https://www.loc.gov/item/nm0258/.