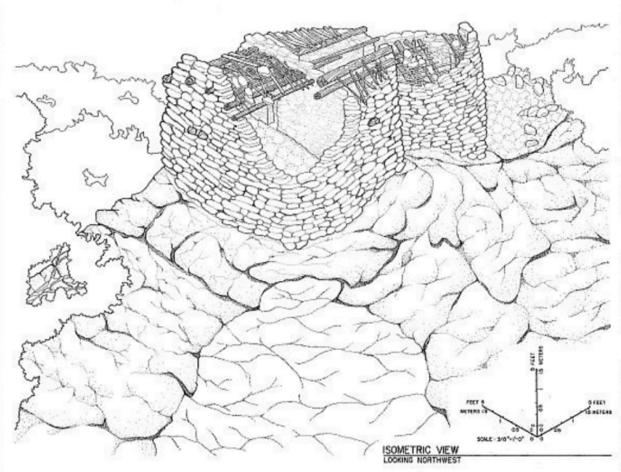
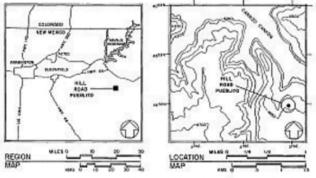
WWW HILL ROAD PUEBLITO

CROW CHITCH PETRODLIPMS (HARS HIS-162) SCACE: ("+ 0"-10"





THE PUEBLITOS ARE SMALL MULTI-ROOMED MASONRY DWELLINGS FOUND IN THE NAVAJO HOMELAND, OR DINETAH REGION OF NORTHWEST NEW MEXICO. DATING FROM THE EARLY 17TH CENTURY, THE PUEBLITOS ARE SIGNIFICANT INDICATORS OF THE COMPLEX SOCIAL RELATIONS THAT EXISTED AMONG THE NAVAJOS, PUEBLOS AND OTHER TRIBES, AND THE SPANIARDS.

THREE OF THE FOUR ROOMS OF THE HILL ROAD PLEBLITO ARE IN EXELLENT CONDITION. ORIGINAL PLASTER IS STILL PRESENT IN SEVERAL AREAS ON THE WALLS. THE STRUCTURE SHOWS THREE CONSTRUCTION PERIODS BETWEEN CA. 1733 AND 1741. THE ORIGINAL TWO ROOMS WERE BUILT ON A SMALL BOULDER OUTCROP, A TWO STOREY THIRD ROOM WAS LATER ADDED ON A LOWER PART OF THE SAME OUTCROP, A LATER FOURTH ROOM, NOW IN RUBBLE, WAS ADDED TO THE SIDE OF THE THIRD ROOM. THE PUEBLITO WAS PROBABLY OCCUPIED UNTIL THE MID 1700'S WHEN THE NAVAJO MOVED SOUTH AND WEST.

THIS PROJECT WAS UNDERTAKEN BY THE ROCKY MOUNTAN REGIONAL OFFICE, NATIONAL PARK SERVICE, UNDER THE DIRECTION OF HISTORICAL ARCHITECT THOMAS G KECHAN DOCUMENTATION WAS COMPLETED DURING THE SUMMED OF 1993, BY THE HISTORIC RESOURCES IMAGING LABORATORY, COLLEGE OF ARCHITECTURE TEXAS A BIM UNIVERSITY, DAVID G. WOODCOOK, DIRECTOR, DOCUMENTATION WAS COMPLETED BY PROJECT SUPERVISOR WILLIAM C. BARBEE AND ARCHITECTURAL TECHNICIANS VERNER W. LAIRD III, KIRTIMALINI S. DHARMADHIKARI AND HAOIBA ZAREEN, ARCHOLOGGAL CONSULTATION WAS PROVIDED BY BUREAU OF LAND MANAGEMENT ARCHOCOGGST PEGGY GANDY FUNCING WAS PROVIDED BY THE BUREAU OF LAND MANAGEMENT, FARMINGTON INSTRICT, FELD OFFICE SPACE WAS PROVIDED BY SAN JUAN COLLEGE THROUGH JUDTH WOODERSON, AUTOCAD TRAINING CENTER MANAGER.

BULDINGS SURVEY

10.37


2

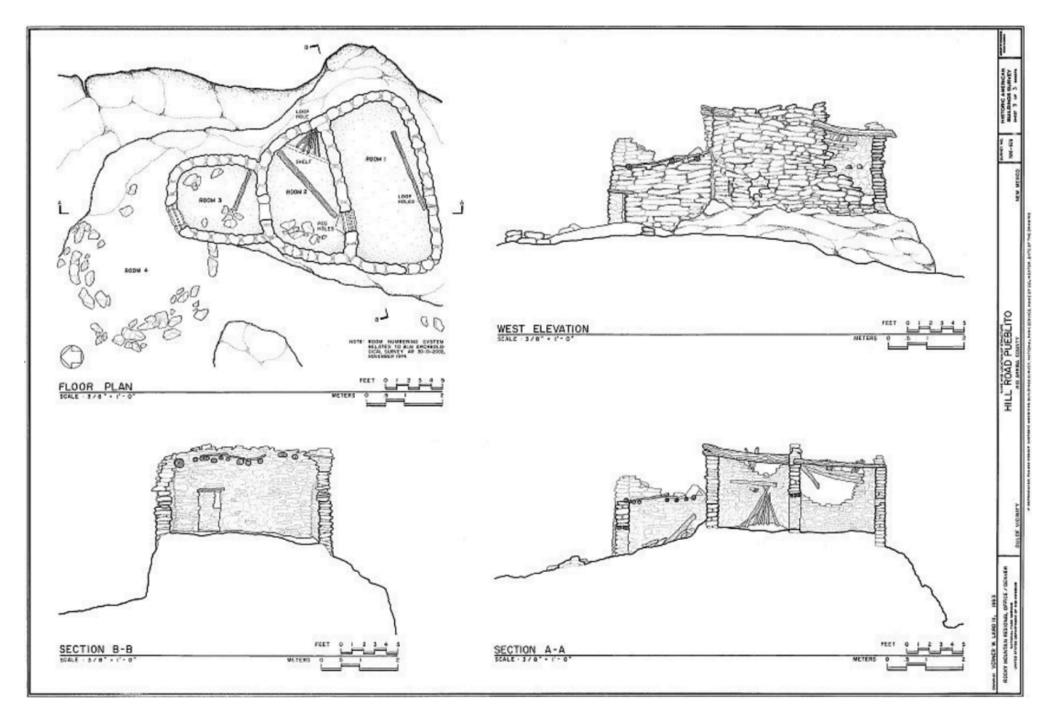
N AZV

ROAD PUEBLITO

TENDO SOL

DON'T MOUNTAIN RESIDENT OFFICE / DEWN





Reference

Historic American Buildings Survey, C., Pueblo Indians, Navajo Indians, Dharmadhikari, K. S., Zareen, H., Gaudy, P. [...] Laird, V. W., Thallheimer, A., photographer. (1933) *Hill Road Pueblito, Carrizo Canyon, Dulce, Rio Arriba County, NM.* Dulce New Mexico Rio Arriba County, 1933. Documentation Compiled After. [Drawings] Retrieved from the Library of Congress, https://www.loc.gov/item/nm0181/.