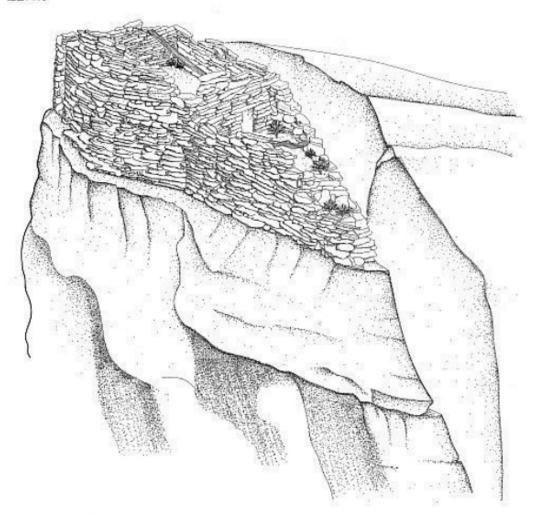
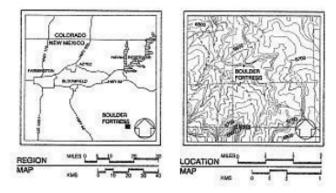
## BOULDER FORTRESS PUEBLITO



فلنصيص بلقيفين فغيسي النصفين فلنحسى بلقافين فغيسي تقيضين فلنحس بلقفين فليعض المنبقين فكنحص المنبقين فلنجيض المنبقين فلنحس

CANYON PETROGRAPHO SCALE IT - 1147



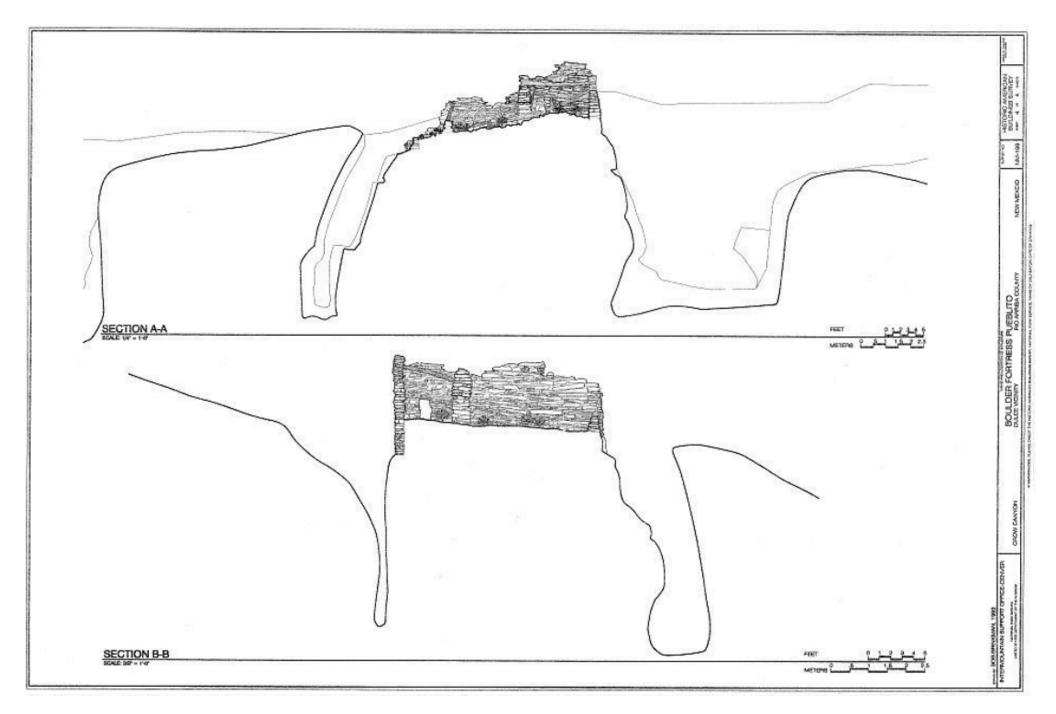


THE PUBBLITOS ARE SMALL MULTI-ROOMED MASONRY DWELLINGS FOUND IN THE NAVAJO HOMELAND, OR DINETAH REGION OF NORTHWEST NEW MEXICO, DATING FROM THE EARLY 17TH CENTURY. THE PUBBLITOS ARE SIGNIFICANT INDICATORS OF THE COMPLEX SOCIAL RELATIONS THAT EXISTED AMONG THE NAVAJO, PUBBLO, OTHER TRIBES, AND WITH THE SPANLARDS.

SOULDER FORTRESS PUEBLITO IS A FOUR-ROOM PUEBLITO LOCATED ON A DETACHED SANDSTONE TALLS BOULDER. ON THE ADJACENT MESA BENCH TO THE NORTH ARE THE REMAINS OF FOUR FORKED-STICK HOGANS AND TWO LARGE TRASH MIDDENS. THE EXTERIOR WALLS OF BOULDER FORTRESS ARE ALONG THE OUTER MOST EDGE OF THE BOULDER. THIS MAXIMIZES THE INTERNAL SPACE TO THE STRUCTURE AND AIDS IN PROHIBITING INTRUDER ACCESS BY EXTENDING THE BOULDER TO NEARLY 30 FEET, FEATURES INCLUDE THE ENTRY DOORWAY WITH ASSOCIATED FOOT-AND-TOE HOLDS CARVED INTO THE BOULDER AND INTACT ROOF BEAMS. THE ARCHITECTURE INDICATES THAT ALL OF THE ROOMS WERE BULT AT THE SAME TIME, ABOUT 1728.

THIS PROJECT WAS ADMINISTERED BY THE INTERMOUNTAIN SUPPORT OFFICE-DENVER, NATIONAL PARK SERVICE, UNDER THE DRECTION OF HISTORICAL ARCHTECT THOMAS G. KECHAN. DOCUMENTATION WAS COMPLETED DURING THE SUMMER OF 1999, BY THE HISTORIC RESOURCES IMAGING LABORATORY, COLLEGE OF ARCHTECTURE, TEXAS ABM LINWERSTY, DAVID G. WOODCOCK, DIRECTOR DOCUMENTATION WAS COMPLETED BY PROJECT SUPERVISOR ROBERT WARDEN, FIELD SUPERVISOR AIMEE BOND, AND ARCHTECTURAL TECHNICIANS BOB BRINKMAN, RUSSELL REID, AND ELIZABETH BRADFORD, ARCHECLOGICAL CONSULTATION WAS PROVIDED BY BUREAU OF LAND MANAGEMENT ARCHEOLOGIST PEGGY GAUDY, FUNDING WAS PROVIDED BY THE BUREAU OF LAND MANAGEMENT, FARMINGTON DISTRICT. FIELD OFFICE SPACE WAS PROVIDED BY SAN JUAN COLLEGE THROUGH JUDITH WOODCRSON, AUTOCAD TRANNING CENTER MANAGER.

## VEGETATION LEGEND COMMON NAME ASSECUATION SCIENTIFIC NAME SAGEDRUSH ARTEMISIA TRICENTATA WOLF GERRY LYCUU BEPLANDER JUNIFER JUNIPERUS NOTE: NUMBERS 1, 2, 3, AND 4 HOLGATE ROOMS AS HOLGATED HIRLINGAL OF LAND NAMEDIANT MICHOGLIDISCAL REPORT NO. LA1100. SITE PLAN METERS



## Reference

Historic American Buildings Survey, C. (1933) *Boulder Fortress Pueblito, Crow Canyon, Dulce, Rio Arriba County, NM.* Dulce New Mexico Rio Arriba County, 1933. Documentation Compiled After. [Drawings] Retrieved from the Library of Congress, <a href="https://www.loc.gov/item/nm0215/">https://www.loc.gov/item/nm0215/</a>.